Viewpoint Parameters

OS reference: E354 685, N823 345

Ground Level Elevation: 381m AOD

Camera Height: 1.5m AGL

311° Direction of view to site centre³:

Distance to nearest turbine: 13,456m

Number of blade tips theoretically visible4: 11

Number of hubs theoretically visible⁴:

Date and time of viewpoint photography: 16/09/2021 @ 10:35

Canon EOS 5D Mk2

50mm (Canon EF 50mm f/1.8)

Information on the limitations of visualisations:

Visualisations of wind farms have a number of limitations which you should be aware of when using them to form a judgement on a wind farm proposal. These include:

- A visualisation can never show exactly what the wind farm will look like in reality due to factors such as: different lighting, weather and seasonal conditions which vary through time and the resolution of the image;
- The images provided give a reasonable impression of the scale of the turbines and the distance to the turbines, but can never be 100% accurate;
- A static image cannot convey turbine movement, or flicker or reflection from the sun on the turbine blades as they move;
- The viewpoints illustrated are representative of views in the area, but cannot represent visibility at all locations;
- To form the best impression of the impacts of the wind farm proposal these images are best viewed at the viewpoint location shown;
- The images must be printed at the right size to be viewed properly (260mm by 820mm);
- You should hold the images flat at a comfortable arm's length. If viewing these images on a wall or board at an exhibition, you should stand at arm's length from the image presented.
- The ZTV presented here takes no account of the screening effects of vegetation or buildings.

Additional notes:

1. This figure has been based on the following parameters:

Turbine layout file: CLASHINDARROCH II.WFL

- · Hub height: 110m Rotor diameter: 140m
- Height to blade tip: 180m
- 2. Turbine positions could be subject to micro-siting (typically up to 50m).
- 3. Direction given as bearing relative to Grid North (BNG).
- 4. The number of turbine blades and hubs theoretically visible is counted from the wireframe in sets of 3 and ignores the screening effects of any intervening objects
- 5. This figure is produced in accordance with SNH Visual Representation of Wind Farms 2017 guidance and also broadly accords with the Landscape Institute's Technical Guidance Note 6/19 (Type 4 Visualisation).



Clashindarroch II Wind Farm Supplementary Information

SI 2021 Figure 7.11a Viewpoint 12: Correen Hills, **Old Military Road**

October 2021



Wood.


90° horizontal field of view

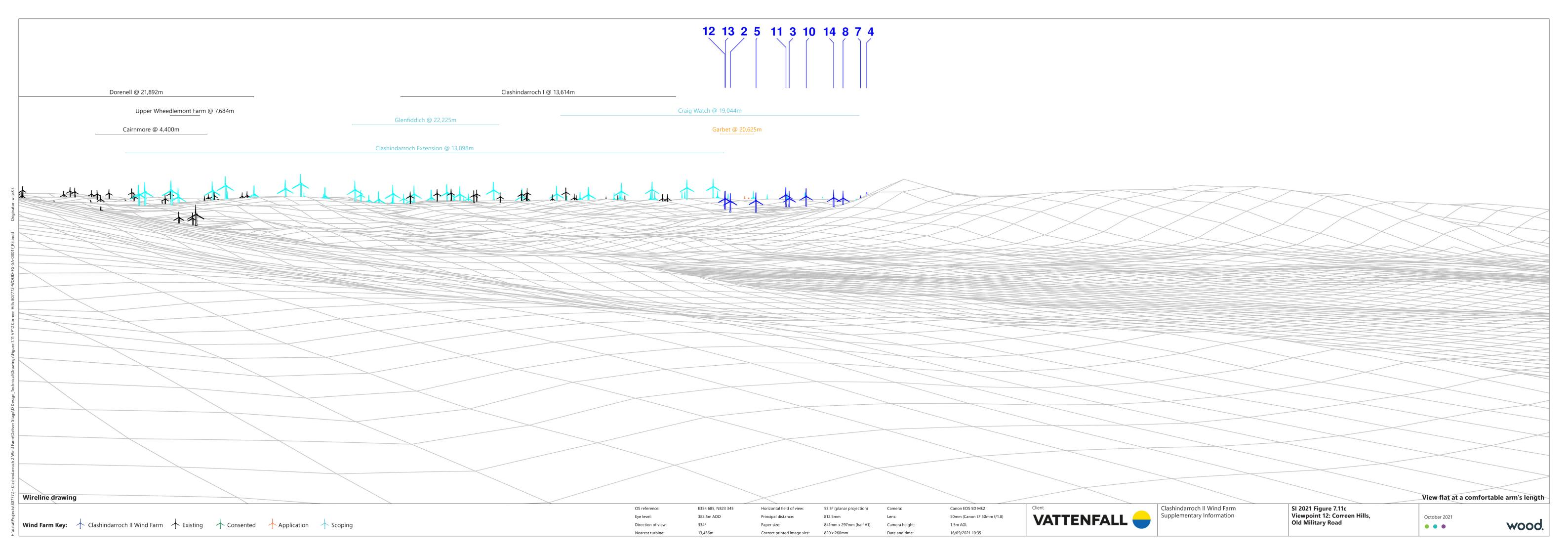
53.5° horizontal field of view


- 3 blade tips may be visible - 6 blade tips may be visible 7 - 9 blade tips may be visible

13 - 14 blade tips may be visible

10 - 12 blade tips may be visible









H:\data\Projects\807772 – Clashindarroch 2 Wind Farm\