





Grid Reference: Grid Reference:
Ground Height:
Direction of Centre of View: <sup>3</sup>
Horizontal Field of View:
Vertical Field of View:
Principal Distance: 345546E 856214N 153.3m AOD 285.00° 53.5° 18.2° 812.5mm


Layout:
Hub Height:
Height to Blade Tip:
Nearest Visible Turbine:
Number of Sets of Tips Visible: <sup>2</sup>
Number of Hubs Visible: <sup>2</sup>

Aultmore
Operational / Under Construction
Lurg Hill



Viewpoint 1: Core Path KT01 - Burn of Aultmore **WIRELINE VISUALISATION 1e** 





Date	By
November 2023	SPB
Image Size	QA
820 x 260mm	DT
Paper Size	Rev
840 x 297mm	-



This visualisation is a planar projection panorama; View flat at a comfortable arm's length.
This data has been output directly from the wireline model; It ignores screening effects of woodland and other intervening objects.
All directions given as bearings relative to Grid North (BNG).

Dire cocation map scale: 1:50,000.

Contains Ordnance Survey data © Crown copyright and database right 2023 © Crown copyright, All rights reserved. 2023 Licence number 100020565

Viewpoint Information:
Grid Reference:
Ground Height:
Direction of Centre of View:
Horizontal Field of View:
Vertical Field of View:
Principal Distance:

345546E 856214N 153.3m AOD 023.00° 53.5° 18.2° 812.5mm Layout Information:
Layout:
Hub Height:
Height to Blade Tip:
Nearest Visible Turbine:
Number of Sets of Tips Visible: <sup>2</sup>
Number of Hubs Visible: <sup>2</sup>


Aultmore.wfl 115m 200m T16 @ 2010m Aultmore
Operational / Under Construction
Lurg Hill

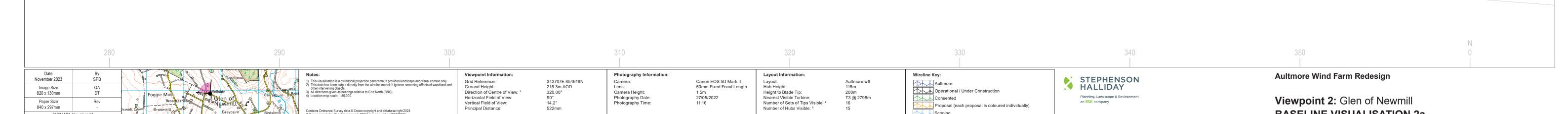


Aultmore Wind Farm Redesign

Viewpoint 1: Core Path KT01 - Burn of Aultmore WIRELINE VISUALISATION 1g







**BASELINE VISUALISATION 2a** 

