


WIRELINE DRAWING



Clashindarroch II

Clashindarroch Extensio

Cairnborrow

Clashindarroch Forest

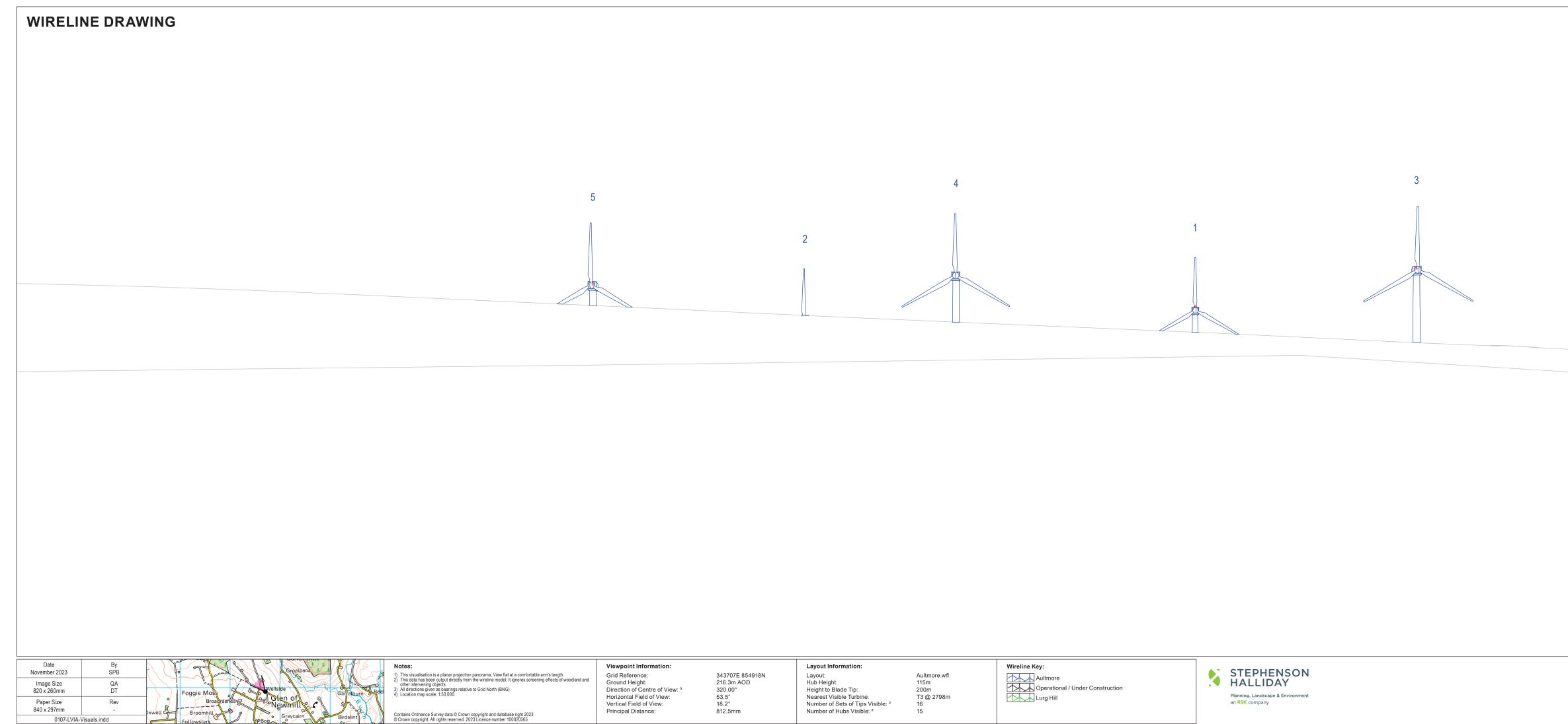
Aultmore Wind Farm Redesign

Viewpoint 2: Glen of Newmill BASELINE VISUALISATION 2c





BASELINE VISUALISATION 2d



VIEW FLAT AT A COMFORTABLE ARM'S LENGTH

Aultmore Wind Farm Redesign

Viewpoint 2: Glen of Newmill WIRELINE VISUALISATION 2e



Date November 2023	By SPB	Groatpans 3 A
Image Size 820 x 260mm	QA DT	Foggie Moss
Paper Size 840 x 297mm	Rev -	Broadrasties Citen of Newmille
0107-LVIA-Visuals.indd		Eollowsters

Notes:

This visualisation is a planar projection panorama; View flat at a comfortable arm's length.
This data has been output directly from the wireline model; It ignores screening effects of woodland and other intervening objects.
All directions given as bearings relative to Grid North (BNG).
Location map scale: 1:50,000.

Contains Ordnance Survey data © Crown copyright and database right 2023 © Crown copyright, All rights reserved. 2023 Licence number 100020565

Viewpoint Information

Grid Reference: Ground Height: Direction of Centre of View: ³ Horizontal Field of View: Vertical Field of View: Principal Distance:

343707E 854918N 216.3m AOD 320.00° 53.5° 18.2° 812.5mm

Photography Information: Camera: Lens: Camera Height: Photography Date: Photography Time:

Canon EOS 5D Mark II 50mm Fixed Focal Length 1.5m 27/05/2022 11:16

Layout Information:

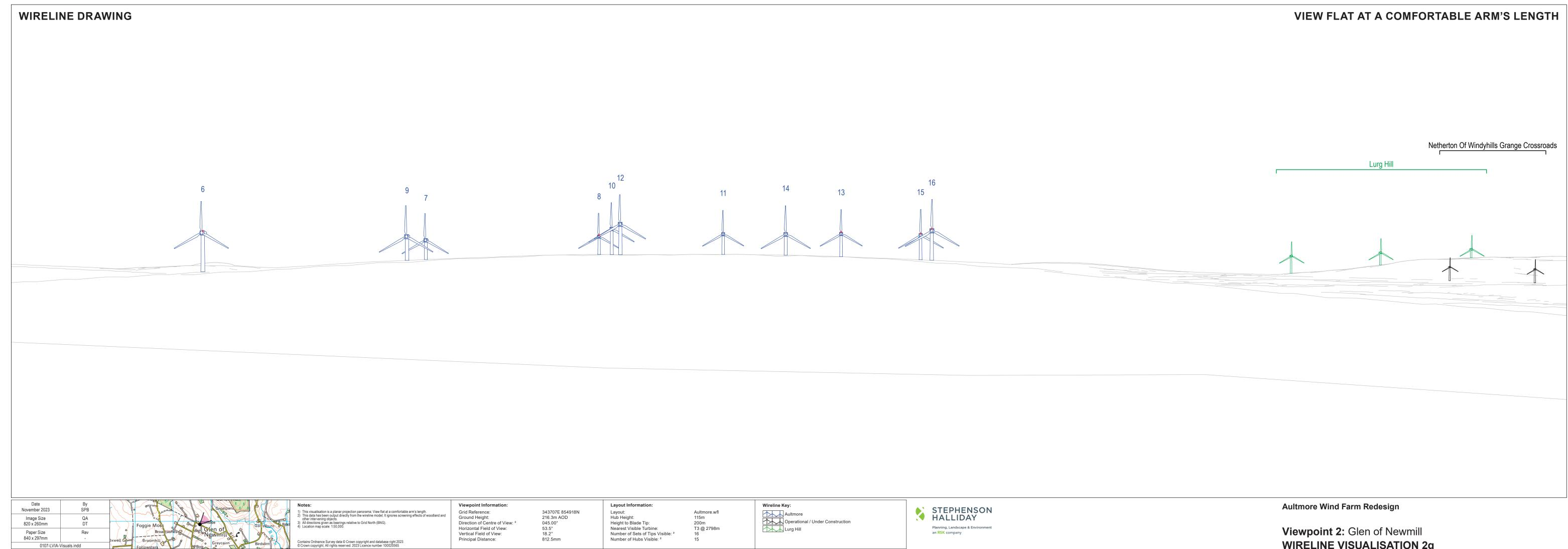
Layout: Hub Height: Height to Blade Tip: Nearest Visible Turbine: Number of Sets of Tips Visible: ² Number of Hubs Visible: ² Aultmore.wfl 115m 200m T3 @ 2798m 16



VIEW FLAT AT A COMFORTABLE ARM'S LENGTH IF VIEWING THIS IMAGE ON A SCREEN, ENLARGE TO FULL SCREEN HEIGHT

Aultmore Wind Farm Redesign

Viewpoint 2: Glen of Newmill **PHOTOMONTAGE VISUALISATION 2f**



WIRELINE VISUALISATION 2g



Date November 2023	By SPB	Groalpans 1 A
Image Size 820 x 260mm	QA DT	Foggie Moss
Paper Size 840 x 297mm	Rev -	Broadrashes To New Miller
0107-LVIA-Visuals.indd		Followsters

Notes:

This visualisation is a planar projection panorama; View flat at a comfortable arm's length.
This data has been output directly from the wireline model, It ignores screening effects of woodland and other intervening objects.
All directions given as bearings relative to Grid North (BNG).
Location map scale: 1:50,000.

Contains Ordnance Survey data © Crown copyright and database right 2023 © Crown copyright, All rights reserved. 2023 Licence number 100020565

Viewpoint Information:

- Grid Reference: Ground Height: Direction of Centre of View: ³ Horizontal Field of View: Vertical Field of View: Principal Distance:
- 343707E 854918N 216.3m AOD 045.00° 53.5° 18.2° 812.5mm

Photography Information: Camera: Lens: Camera Height: Photography Date: Photography Time:

Canon EOS 5D Mark II 50mm Fixed Focal Length 1.5m 27/05/2022 11:16

Layout Information: Layout:

Aultmore.wfl 115m 200m T3 @ 2798m 16 Hub Height: Height to Blade Tip: Nearest Visible Turbine: Number of Sets of Tips Visible: ² Number of Hubs Visible: ²



VIEW FLAT AT A COMFORTABLE ARM'S LENGTH IF VIEWING THIS IMAGE ON A SCREEN, ENLARGE TO FULL SCREEN HEIGHT

Aultmore Wind Farm Redesign

Viewpoint 2: Glen of Newmill PHOTOMONTAGE VISUALISATION 2h

PHOTOMONTAGE

Date November 2023	By SPB	Groatpans 1
Image Size 820 x 260mm	QA DT	Foggie Moss
Paper Size 840 x 297mm	Rev -	Broadrashess Creen of New Minile
0107-LVIA-Visuals.indd		Echlowstere

Notes:

This visualisation is a planar projection panorama; View flat at a comfortable arm's length.
This data has been output directly from the wireline model; It ignores screening effects of woodland and other intervening objects.
All directions given as bearings relative to Grid North (BNG).
Location map scale: 1:50,000.

Contains Ordnance Survey data © Crown copyright and database right 2023 © Crown copyright, All rights reserved. 2023 Licence number 100020565

Viewpoint Information:

Grid Reference: Ground Height: Direction of Centre of View: ³ Horizontal Field of View: Vertical Field of View: Principal Distance:

343706E 854918N 216.4m AOD 045.00° 53.5° 18.2° 812.5mm

VIEW FLAT AT A COMFORTABLE ARM'S LENGTH IF VIEWING THIS IMAGE ON A SCREEN, ENLARGE TO FULL SCREEN HEIGHT

Photography Information: Camera: Lens: Camera Height: Photography Date: Photography Time:

NIKON D810 50mm Fixed Focal Length 1.5m 31/08/2022 20:45

Layout Information: Layout:

Aultmore.wfl 115m 200m T3 @ 2797m 16 Hub Height: Height to Blade Tip: Nearest Visible Turbine: Number of Sets of Tips Visible: ² Number of Hubs Visible: ² 15

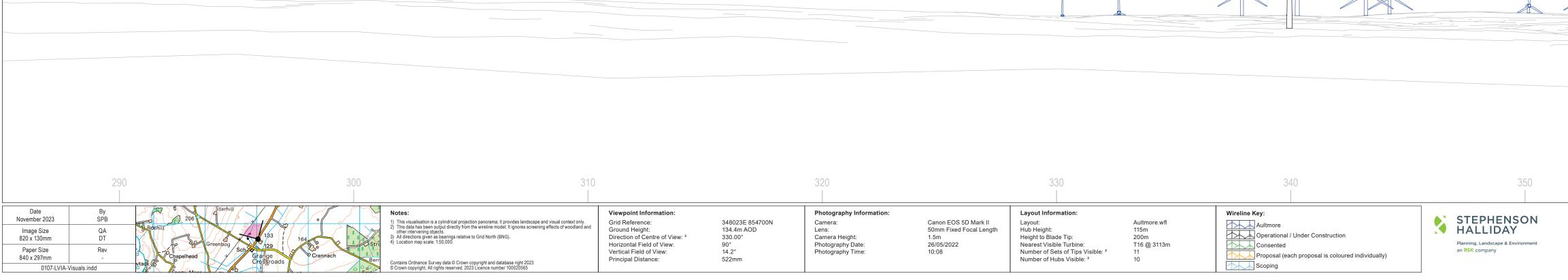


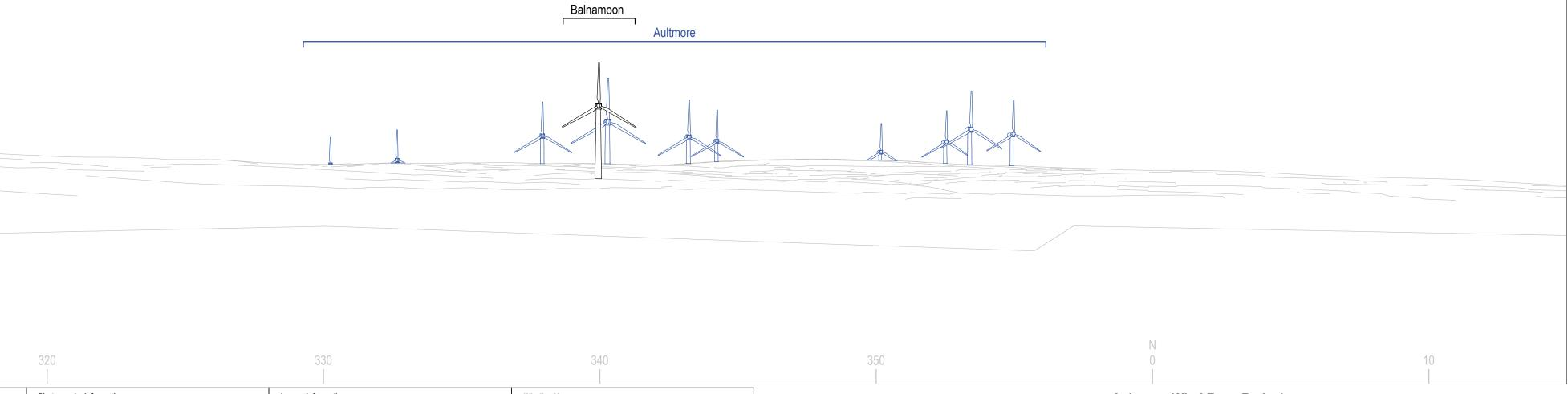
Aultmore Wind Farm Redesign

Viewpoint 2: Glen of Newmill - Night **PHOTOMONTAGE VISUALISATION 2i**



WIRELINE DRAWING



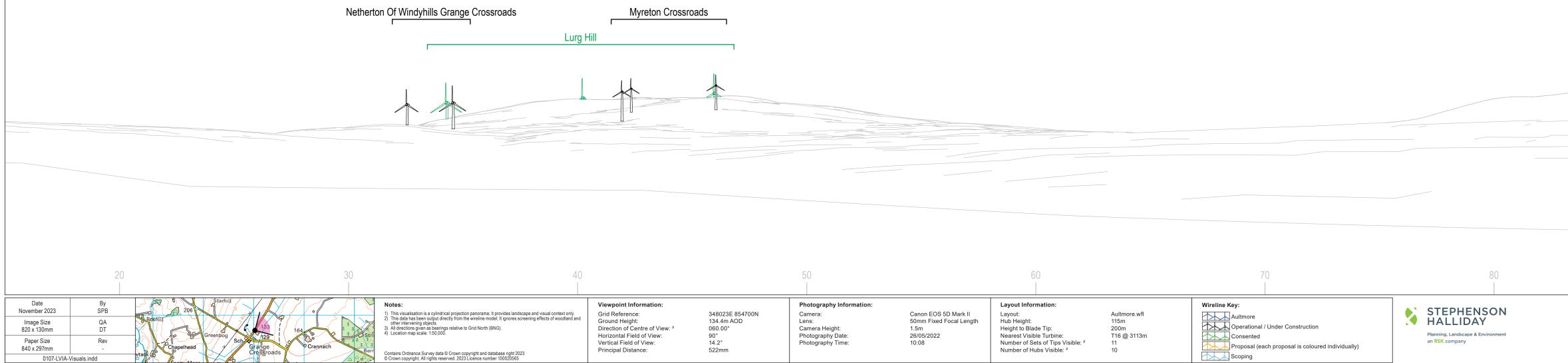


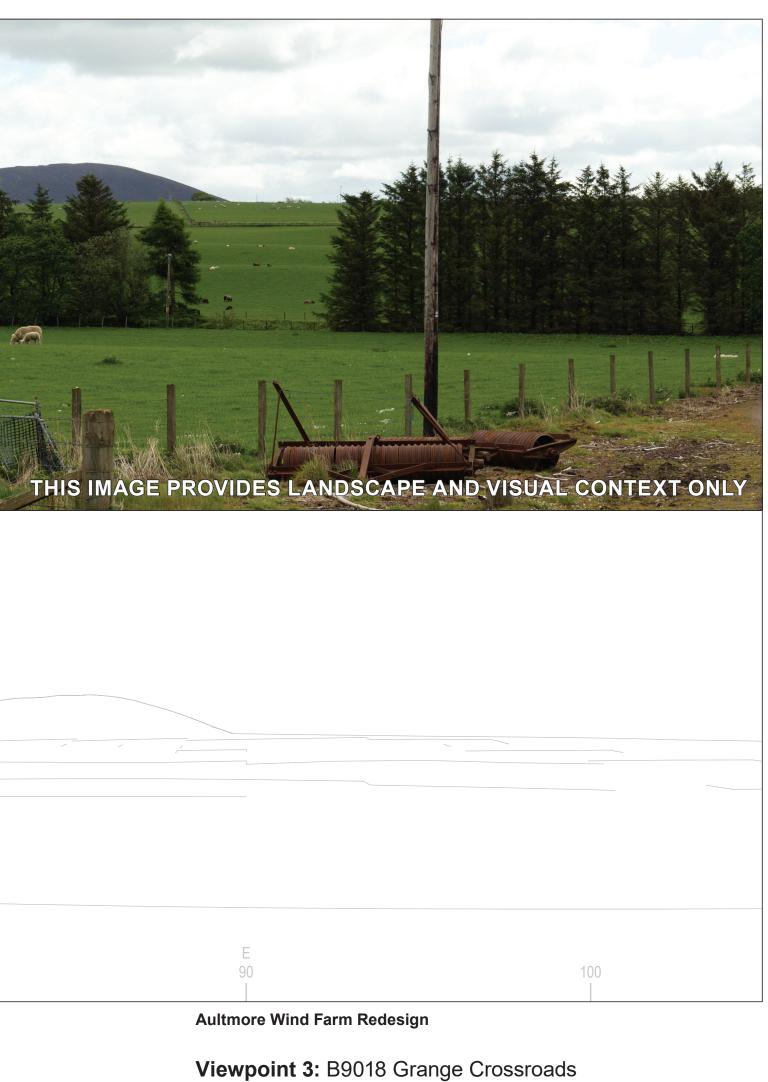
Aultmore Wind Farm Redesign

Viewpoint 3: B9018 Grange Crossroads BASELINE VISUALISATION 3a



WIRELINE DRAWING





BASELINE VISUALISATION 3b

