


Paper Size 840 x 297mm

Viewpoint 20: A96 south of Keith **PHOTOMONTAGE VISUALISATION 20e** 







Vertical Field of View: Principal Distance:

332592E 859353N 37.6m AOD 098.50° 53.5° 18.2° 812.5mm

Nearest Visible Turbine:
Number of Sets of Tips Visible: <sup>2</sup> Number of Hubs Visible: 2



Viewpoint 21: B9015 near Fochabers **WIRELINE VISUALISATION 21c** 



Paper Size 840 x 297mm

Grid Reference:
Ground Height:
Direction of Centre of View: <sup>3</sup>
Horizontal Field of View:
Vertical Field of View:
Principal Distance:

Camera: Lens: Camera Height: Photography Date: Photography Time:

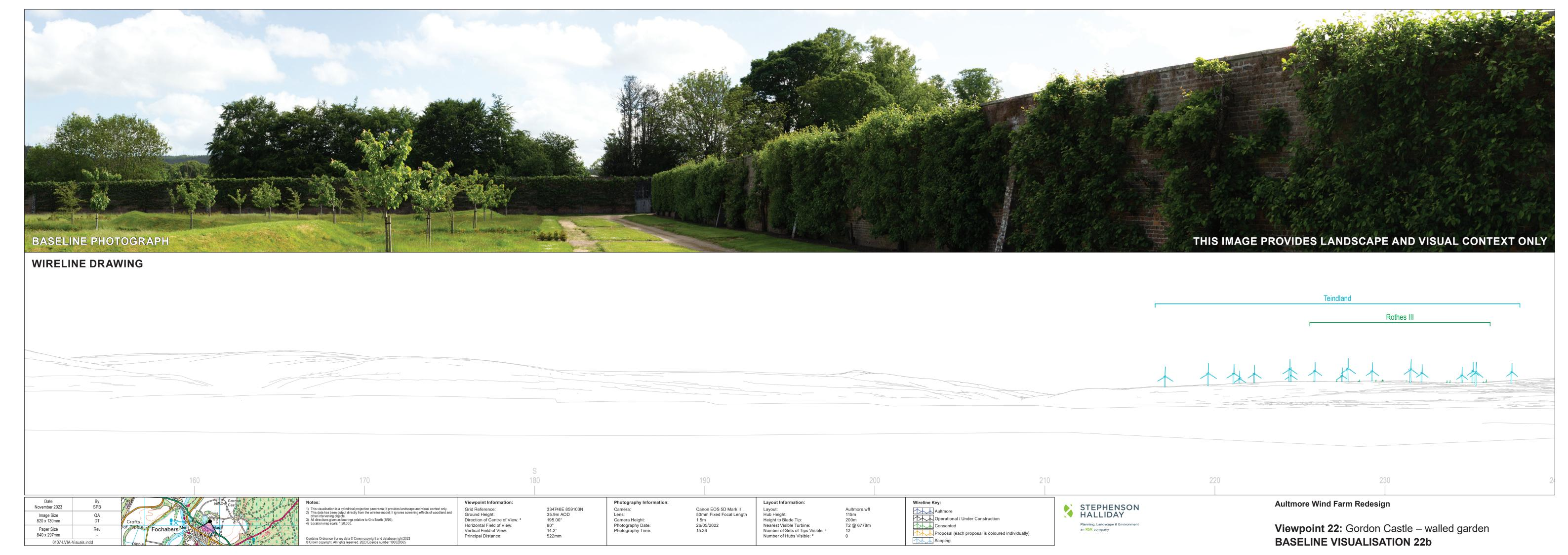
Hub Height:
Height to Blade Tip:
Nearest Visible Turbine:
Number of Sets of Tips Visible: <sup>2</sup>
Number of Hubs Visible: <sup>2</sup>


Aultmore.wfl 115m 200m T2 @ 8924m



Viewpoint 21: B9015 near Fochabers **PHOTOMONTAGE VISUALISATION 21d** 







Grid Reference:
Ground Height:
Direction of Centre of View:
Horizontal Field of View:
Vertical Field of View:
Principal Distance:

334746E 859103N 35.9m AOD 099.50° 53.5° 18.2° 812.5mm

Layout:
Hub Height:
Height to Blade Tip:
Nearest Visible Turbine:
Number of Sets of Tips Visible: <sup>2</sup>
Number of Hubs Visible: <sup>2</sup>



Viewpoint 22: Gordon Castle – walled garden **WIRELINE VISUALISATION 22c** 



Paper Size 840 x 297mm

Viewpoint 22: Gordon Castle – walled garden **PHOTOMONTAGE VISUALISATION 22d** 

